18,445

Stonington, Connecticut

General ACS, 2015–2019	Stonington	State
Land Area mi ²	39	4,842
Population Density people per mi ²	477	738
Number of Households	8,210	1,370,746
Median Age	50.8	41.0
Median Household Income	\$81,667	\$78,444
Poverty Rate	7%	10%

Economy

To	o In	dus	tries
10		uus	LIICS

CT Department of Labor, 2019	Employment	Employers	Av. Wages
1 Accommodation & Food Services	1,759	91	\$23,069
2 Arts, Entertainment, & Recreation	942	33	\$34,053
3 Health Care & Social Assistance	912	50	\$49,481
4 Retail Trade	877	118	\$33,458
5 Manufacturing	727	34	\$67,417
All Industries	7,740	848	\$47,506

SOTS Business Registrations

Secretary of the State, June 2021 Total Active Businesses

New E	Business Reg	gistratio	ns by Year				
2001	63	2006	100	2011	78	2016	82
2002	113	2007	95	2012	87	2017	101
2003	82	2008	78	2013	95	2018	97
2004	72	2009	88	2014	74	2019	118
2005	107	2010	71	2015	86	2020	107

1,509

Key Employers

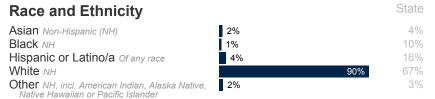
Data from municipalities, 2021

- Davis Standard Llc
- 2 Aquarion Water Co
- 3 Realty3 Ct Stonington
- 4 Westerly Sun
- 6 Alupower Inc

Demographics

ACS. 2015-2019

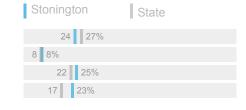
Age Distribution			State
Under 10	1,541	8%	11%
10 to 19	1,989	11%	13%
20 to 29	1,626	9%	13%
30 to 39	1,737	9%	12%
40 to 49	2,109	11%	13%
50 to 59	3,411	18%	15%
60 to 69	2,779	15%	12%
70 to 79	2,078	11%	7%
80 and over	1,175	6%	5%





Educational Attainment High School Diploma Only

Associate Degree Bachelor's Degree Master's Degree or Higher



Housing

Median Home Value Median Rent Housing Units

Owner-Occupied Detached or Semi-Detached Vacant

9,512	1,516,629
Stonington	State
	66 73%
	64 71%
10 14%	

\$275,400

\$1,180

Schools

CT Department of Education, 2020-21

School Districts	Available Grades	Total Enrollment	Pre-K Enrollment	4-Year Grad Rate (2018-19)
Stonington School District	PK-12	1,901	41	90%
Statewide	-	513,079	15,300	88%

Smarter Balanced Assessments Met or exceeded expectations, 2018/19 Math Stonington School District 66% 77% Statewide 48% 56%

\$335,100

\$1,133







Current Population

Stonington, Connecticut

18,445

Labor Force

CT Department of Labor, 2020

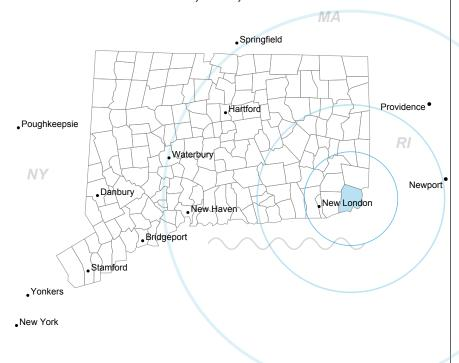
Employed Unemployed

Unemployment Rate Self-Employment Rate* *ACS, 2015–2019 Stonington State

8,666 1,724,621
680 148,010

7 8%

Catchment Areas of 15mi, 30mi, and 60mi



Access

ACS, 2015-2019

Mean Commute Time Pre-Covid No Access to a Car No Internet Access

Commute Mode

Public Transport
Walking or Cycling
Driving
Working From Home Pre-Covid

Public Transit

CT*transit* Service Other Public Bus Operations Train Service Stonington State

24 min 26 min

3 9%

8 12%

Southeast Area Transit District (SEAT) Amtrak

Fiscal Indicators

CT Office of Policy and Management, SFY 2017-18

Municipal Revenue

Total Revenue	\$74,104,634
Property Tax Revenue	\$61,609,175
per capita	\$3,314
per capita, as % of state av.	109%
Intergovernmental Revenue	\$8,900,389
Revenue to Expenditure Ratio	108%

Boston*

Municipal Expenditure

Total Expenditure	\$68,936,496
Educational	\$43,386,381
Other	\$25,550,115

Grand List

Equalized Net Grand List	\$3,905,088,64
per capita	\$211,669
per capita, as % of state av.	138%
Comm./Indust. Share of Net Grand Li	ist 14%

Actual Mill Rate	22.98
Equalized Mill Rate	15.66

Municipal Debt

Moody's Rating	Aa1
Total Indebtness	\$76,377,914
per capita	\$4,140
per capita, as % of state av.	160%
as percent of expenditures	111%

Annual Debt Service \$7,746,945 as % of expenditures 11%



Search AdvanceCT's **SiteFinder**, Connecticut's most comprehensive online database of available commercial properties. ctdata.org/sitefinder

About Town Profiles

The Connecticut Town Profiles are two-page reports of demographic and economic information for each of Connecticut's 169 municipalities. Reports for 2016-2019 are available from profiles.ctdata.org.

Feedback is welcome, and should be directed to info@ctdata.org.

These Profiles can be used free of charge by external organizations, as long as *AdvanceCT* and *CTData Collaborative* are cited. No representation or warranties, expressed or implied, are given regarding the accuracy of this information.





